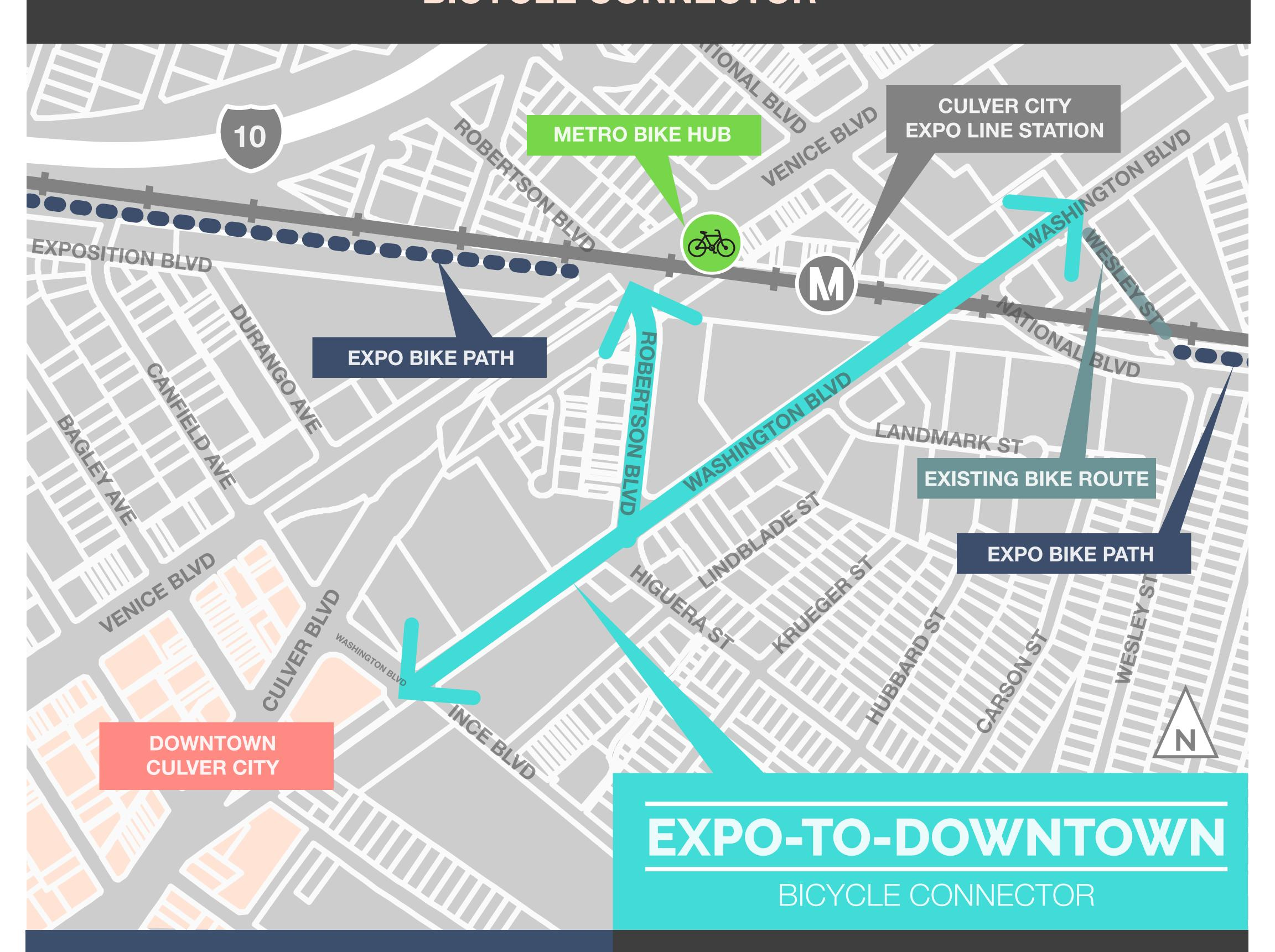
## EXPO-TO-DOWNTOWN

**BICYCLE CONNECTOR** 



## CONTEXT

With the opening of the Expo Line, Culver City is experiencing a change in transportation and development patterns near the station area. The City is taking advantage of this opportunity by encouraging transit-oriented development and multimodal transportation options. These strategies will help existing and new residents and commuters move around our community more easily by walking, biking, and transit.







provide a safe, family-friendly connection between the Expo Line, Expo Bike Path, and Downtown Culver City



### PROMOTE MOBILITY

design streets for people of all ages and abilities to walk and bike comfortably





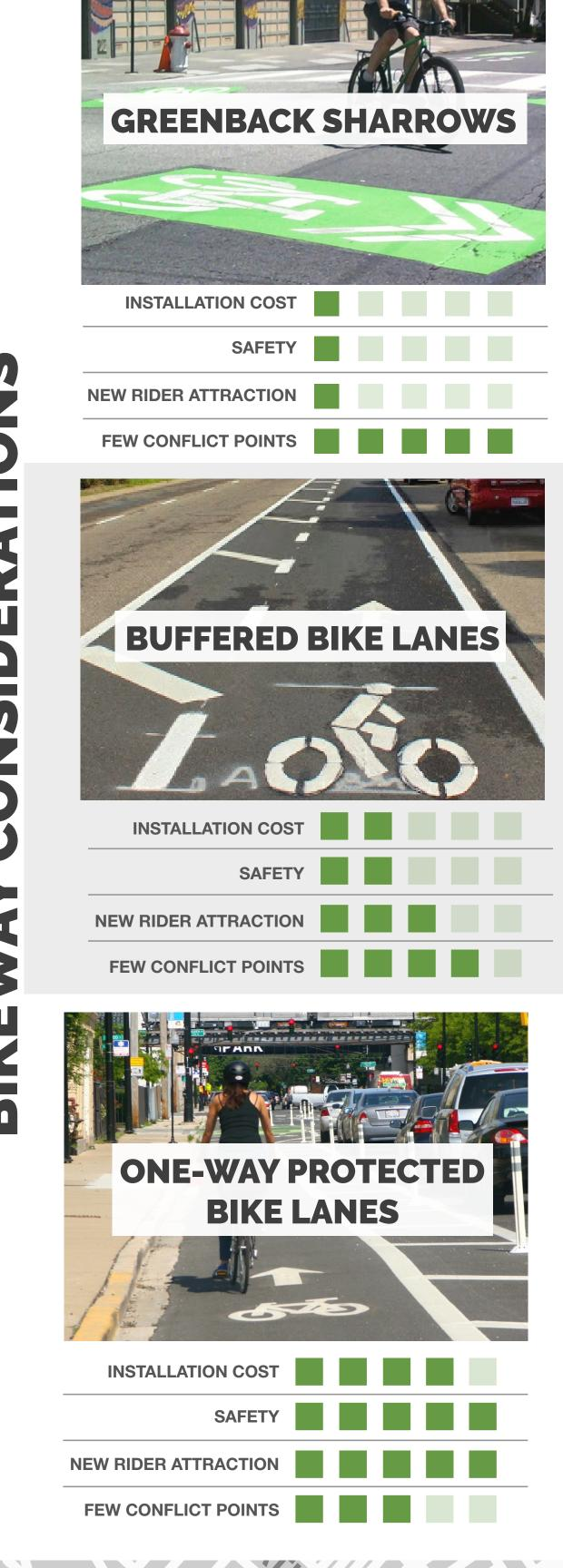


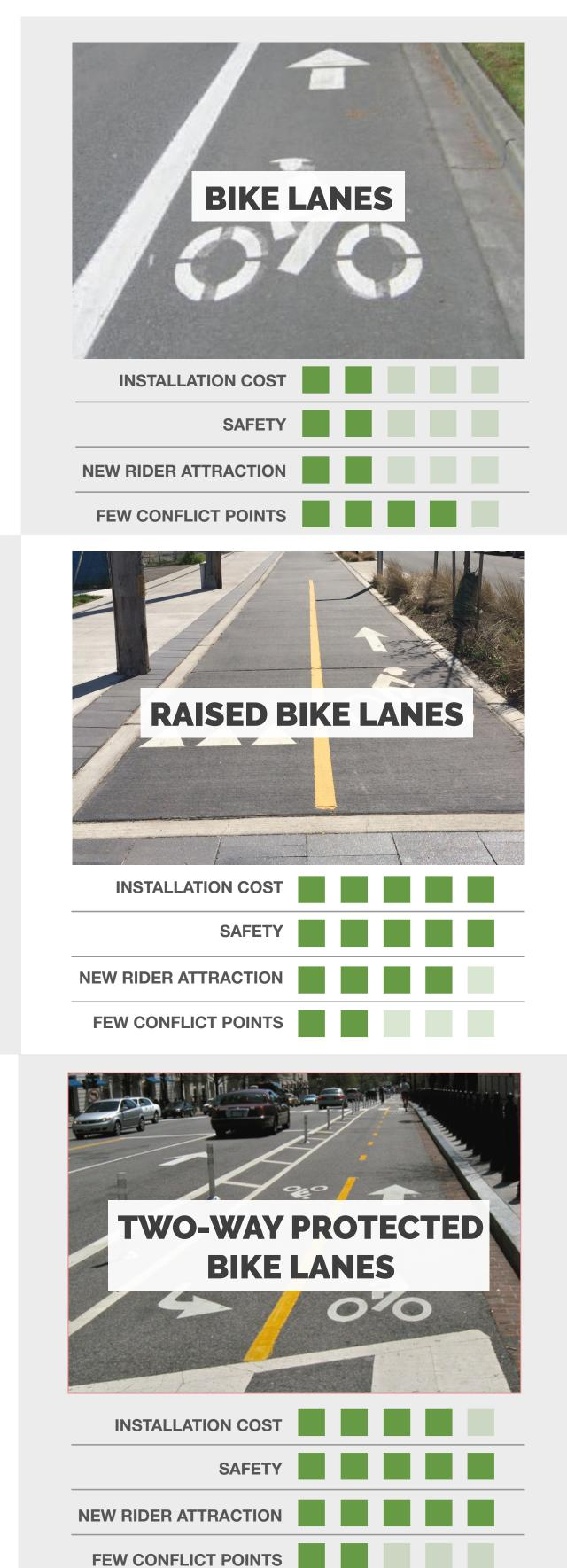
increase physical activity and reduce emissions

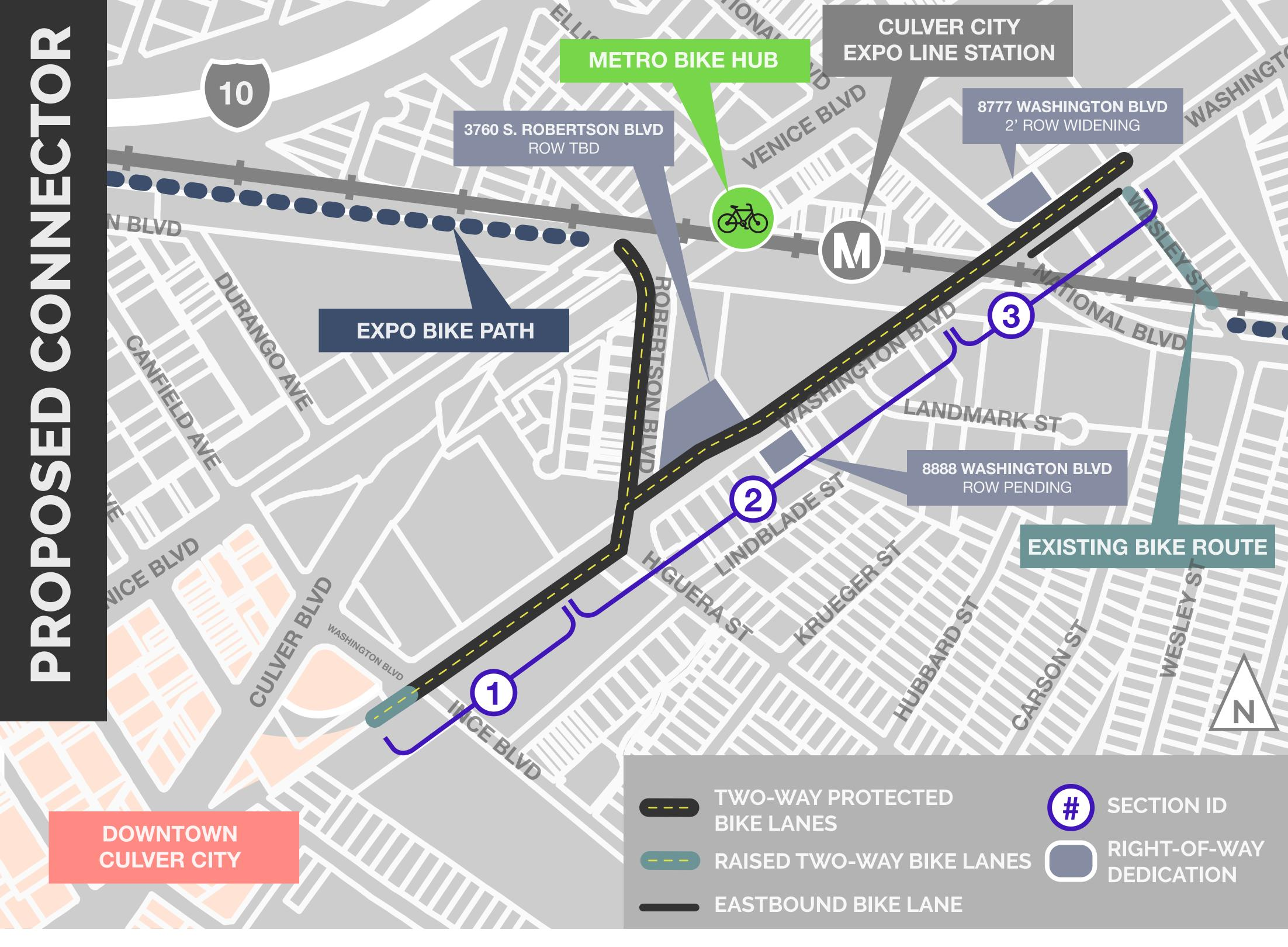
## PROJECT OVERVIEW

The project team was tasked with developing a feasible way to provide a high-quality bikeway between the Expo Line Station and Downtown Culver City. The consultant team considered a range of bikeway types, ranging from sharrows to painted bike lanes to protected bike lanes. To provide a safe and comfortable experience, the project team is recommending a two-way protected bike lane with signalized intersections.

Based on stakeholder input, the City could consider implementing only a portion of the recommended alternative that would achieve some of the project's objectives.







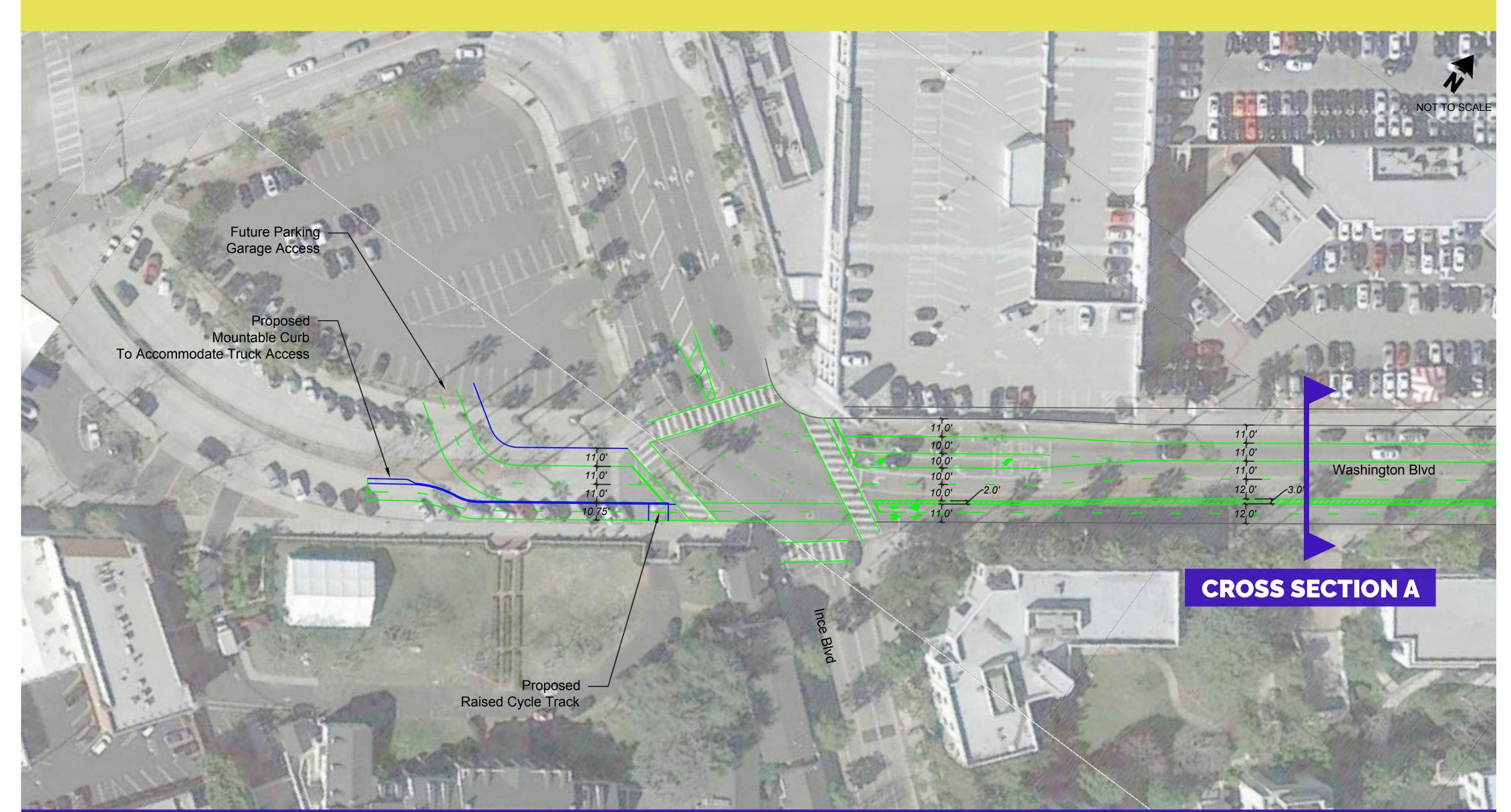
# 1) WASHINGTON/INCE

**FEATURES:** 





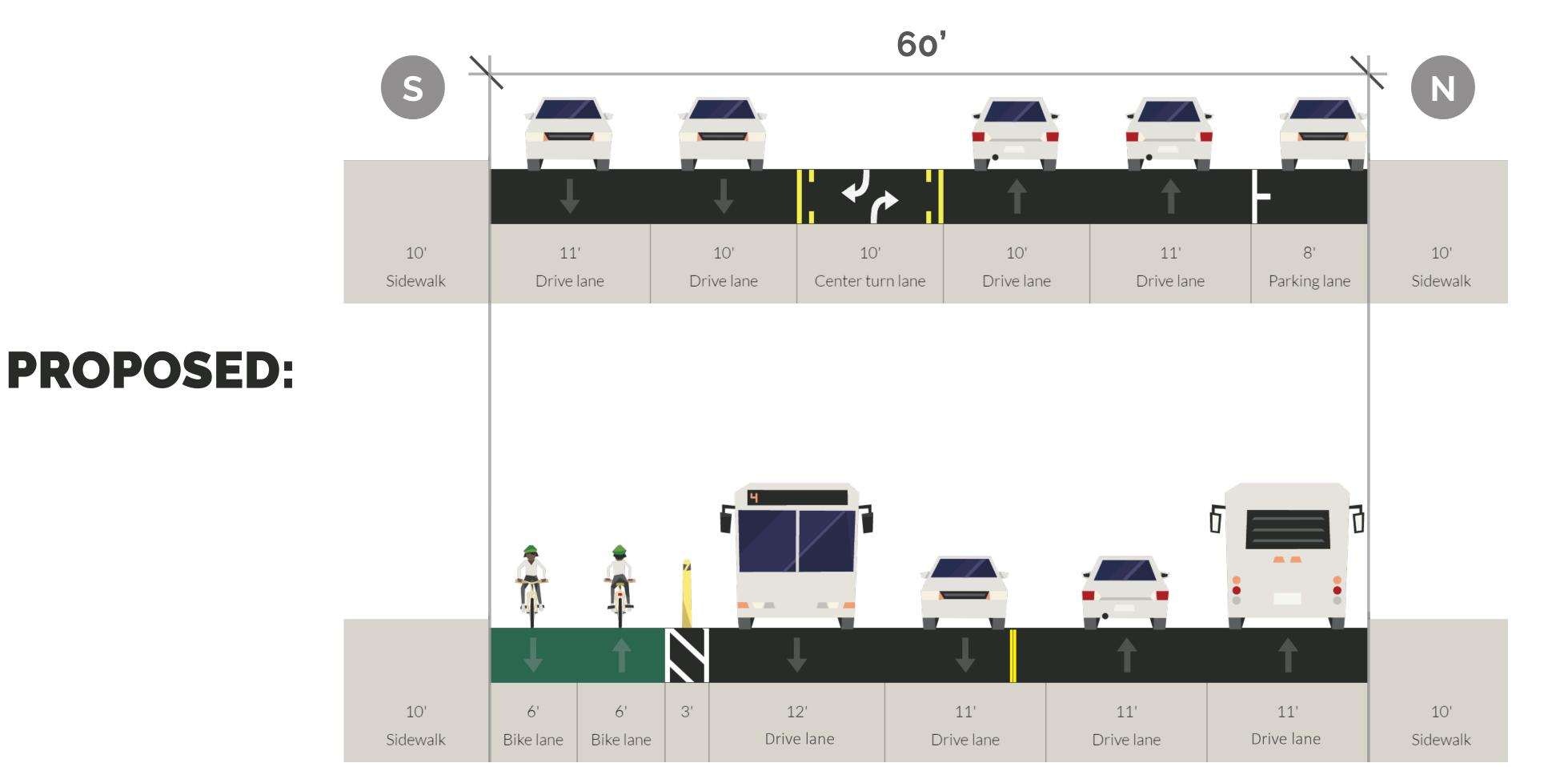




**CROSS SECTION A** 

## WASHINGTON BLVD FROM INCE BLVD TO ROBERTSON BLVD

### **EXISTING:**



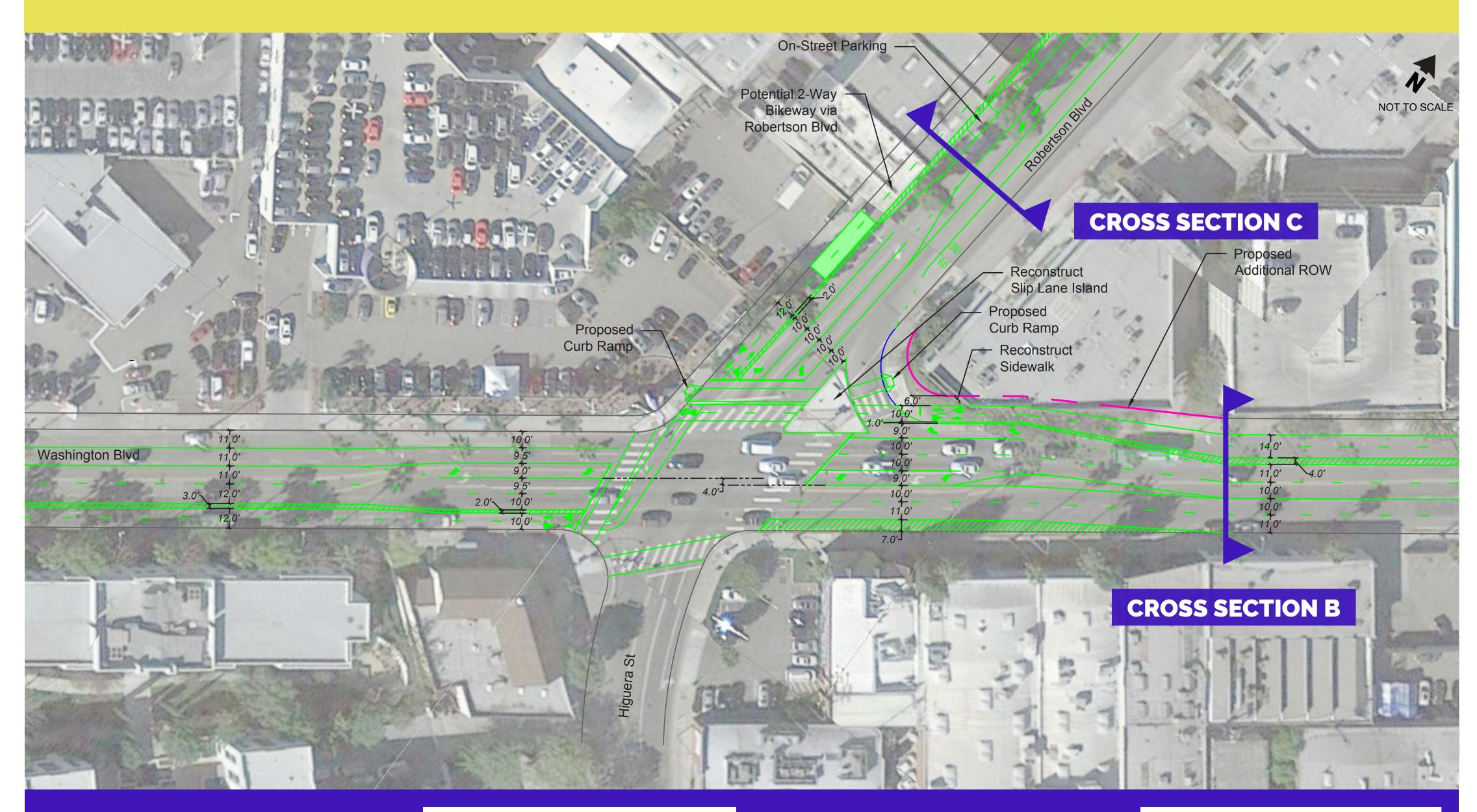
# 2 WASHINGTON/ROBERTSON/HIGUERA

### **FEATURES:**





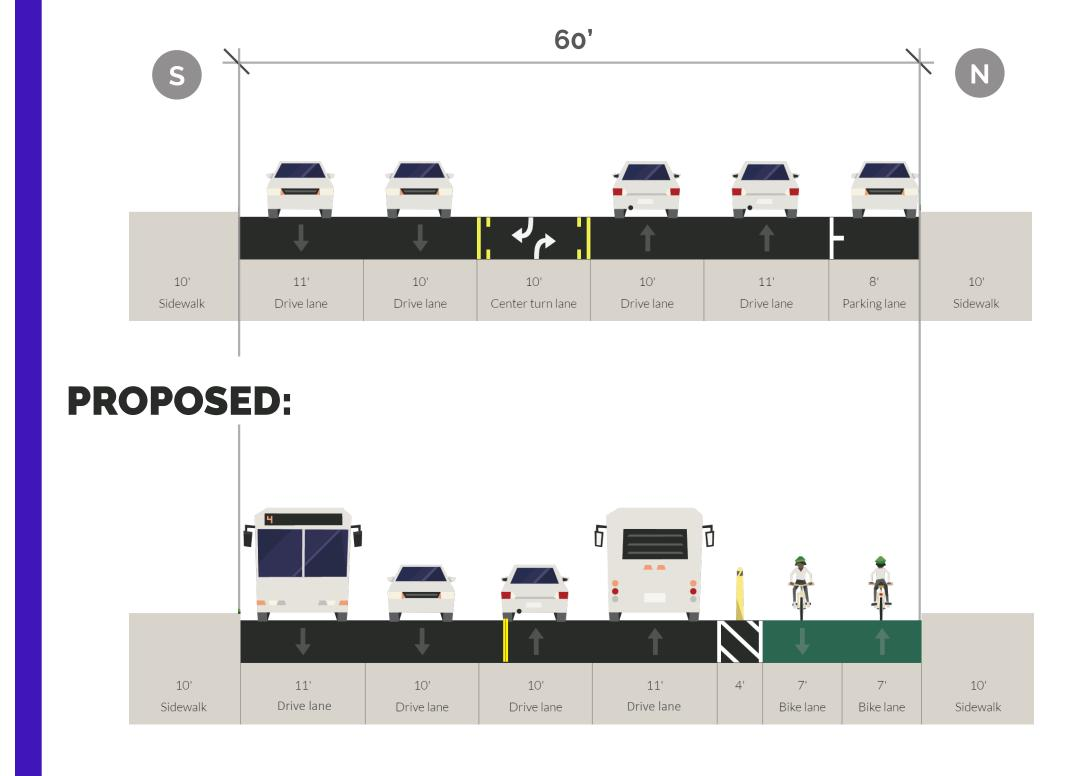




## **CROSS SECTION B**

**WASHINGTON BLVD** FROM ROBERTSON BLVD/HIGUERA ST TO **LANDMARK ST** 

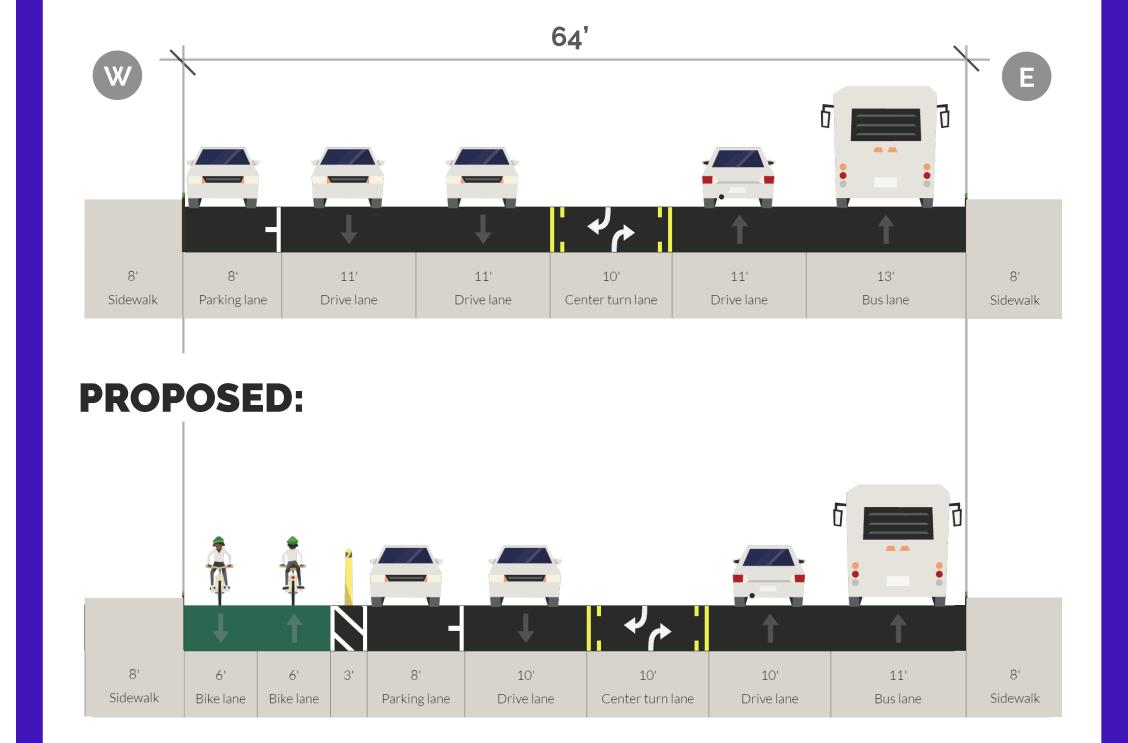
#### **EXISTING:**



## CROSS SECTION C

**ROBERTSON BLVD** FROM WASHINGTON BLVD TO VENICE BLVD

#### **EXISTING:**



# (3) WASHINGTON/NATIONAL

### **FEATURES:**



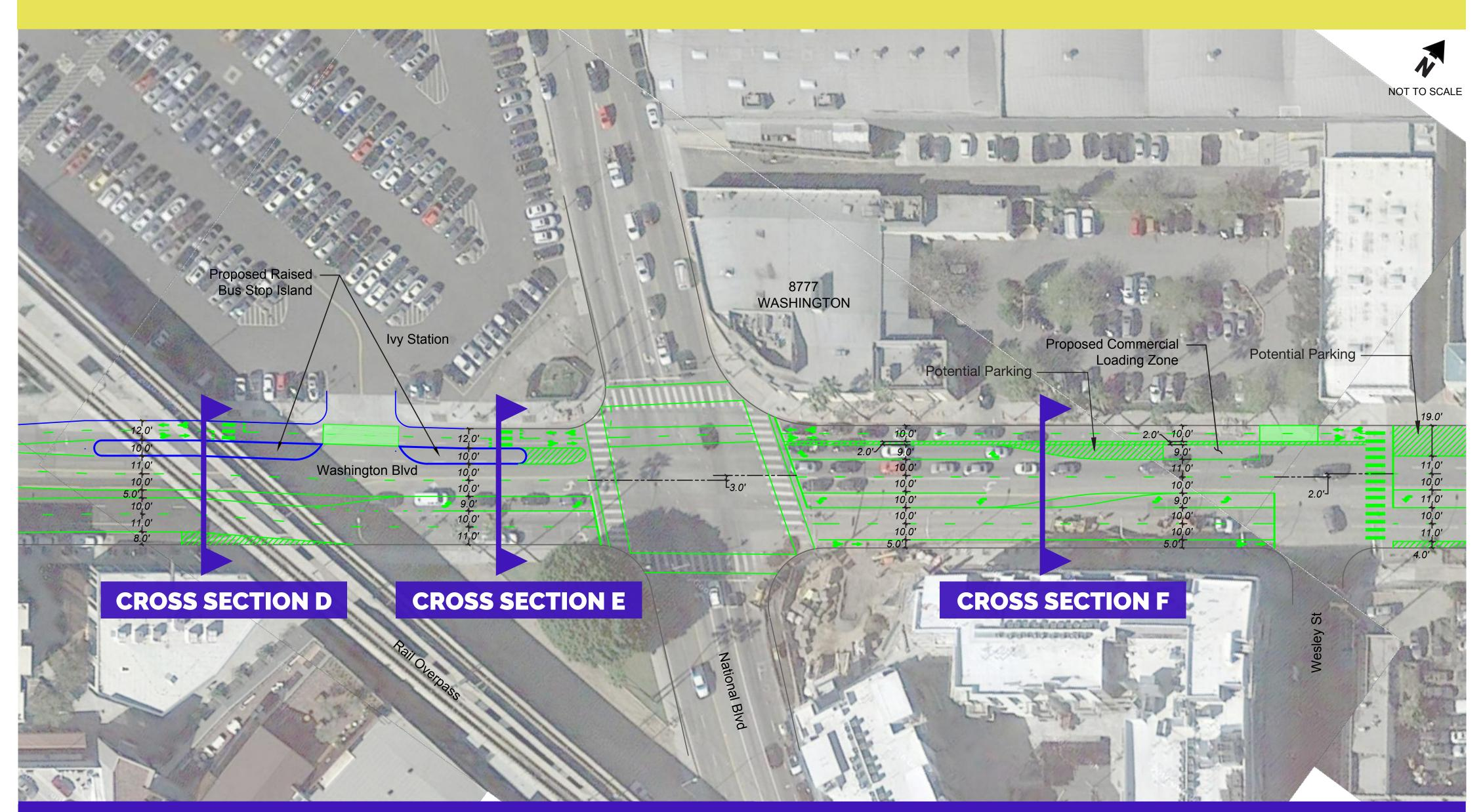








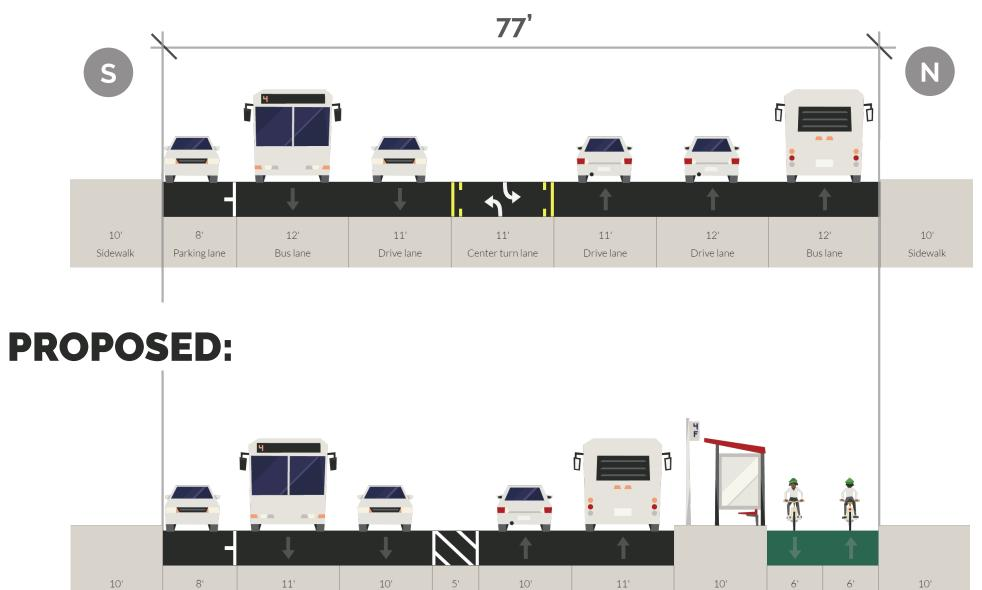
**EAST OF NATIONAL BLVD** 



## CROSS SECTION D

**WASHINGTON BLVD UNDER RAIL OVERPASS** 

### **EXISTING:**

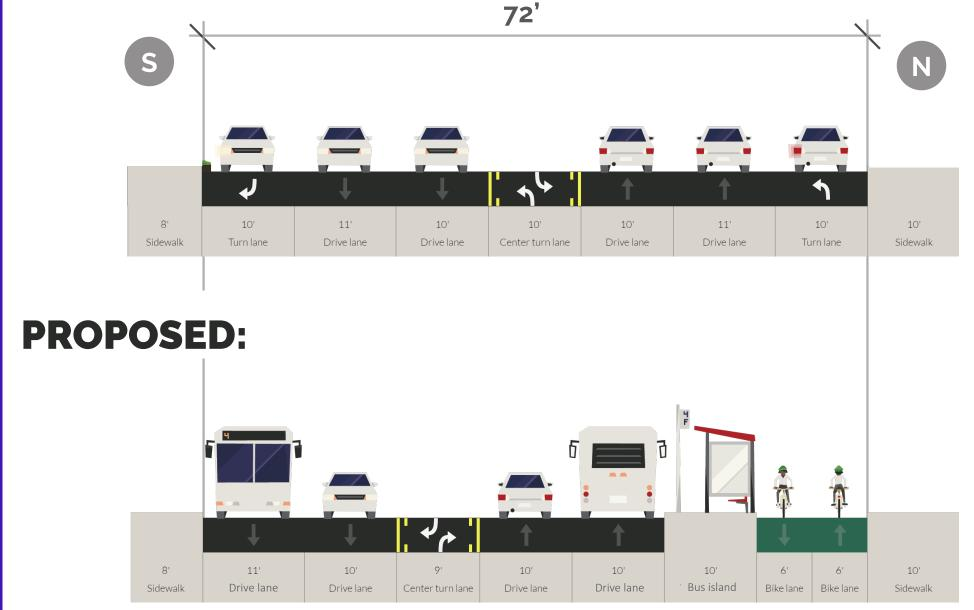


Buffer

## CROSS SECTION E

**WASHINGTON BLVD** FROM RAIL OVERPASS TO NATIONAL BLVD

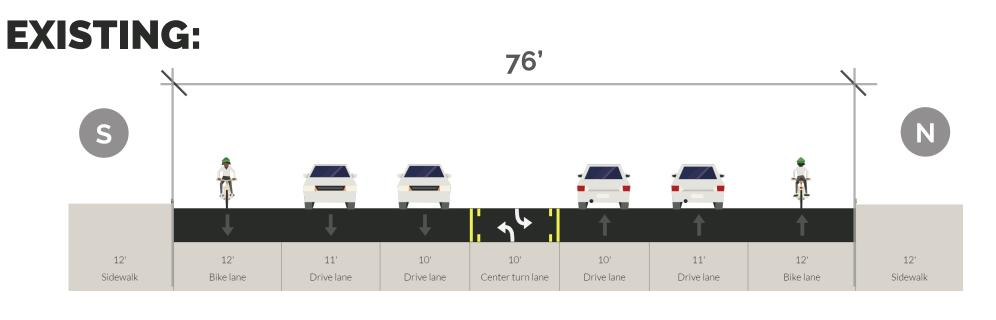
**EXISTING:** 



### **CROSS SECTION F**

Drive lane

**WASHINGTON BLVD FROM NATIONAL BLVD TO WESLEY ST** 



Drive lane

Bike lane Bike lane

